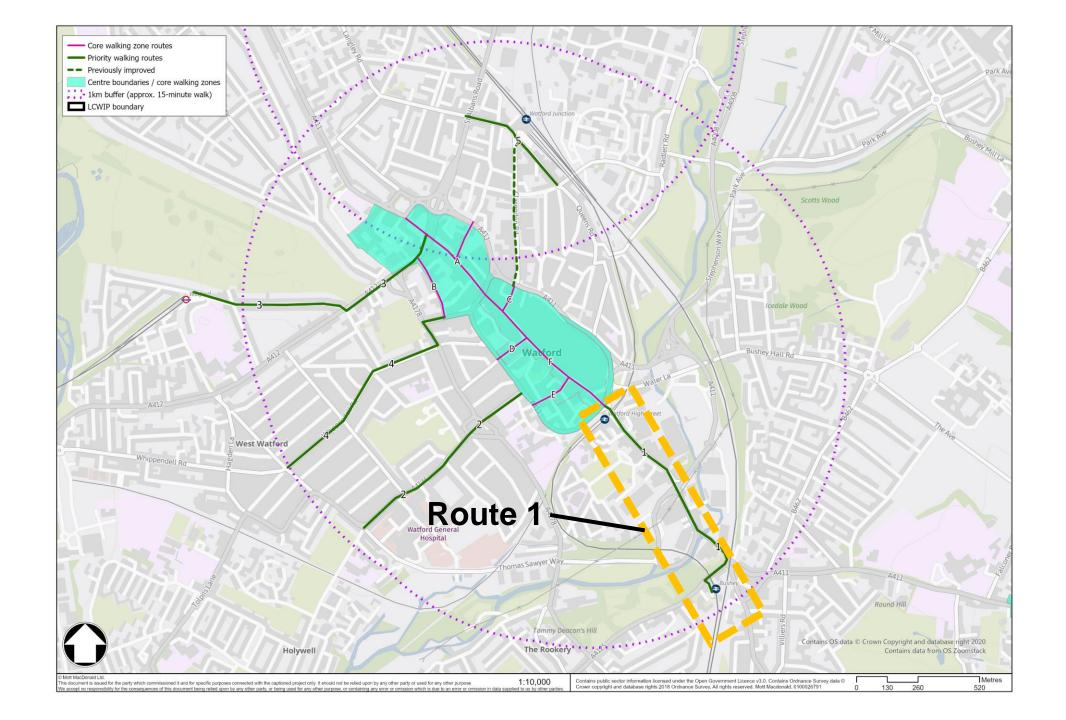
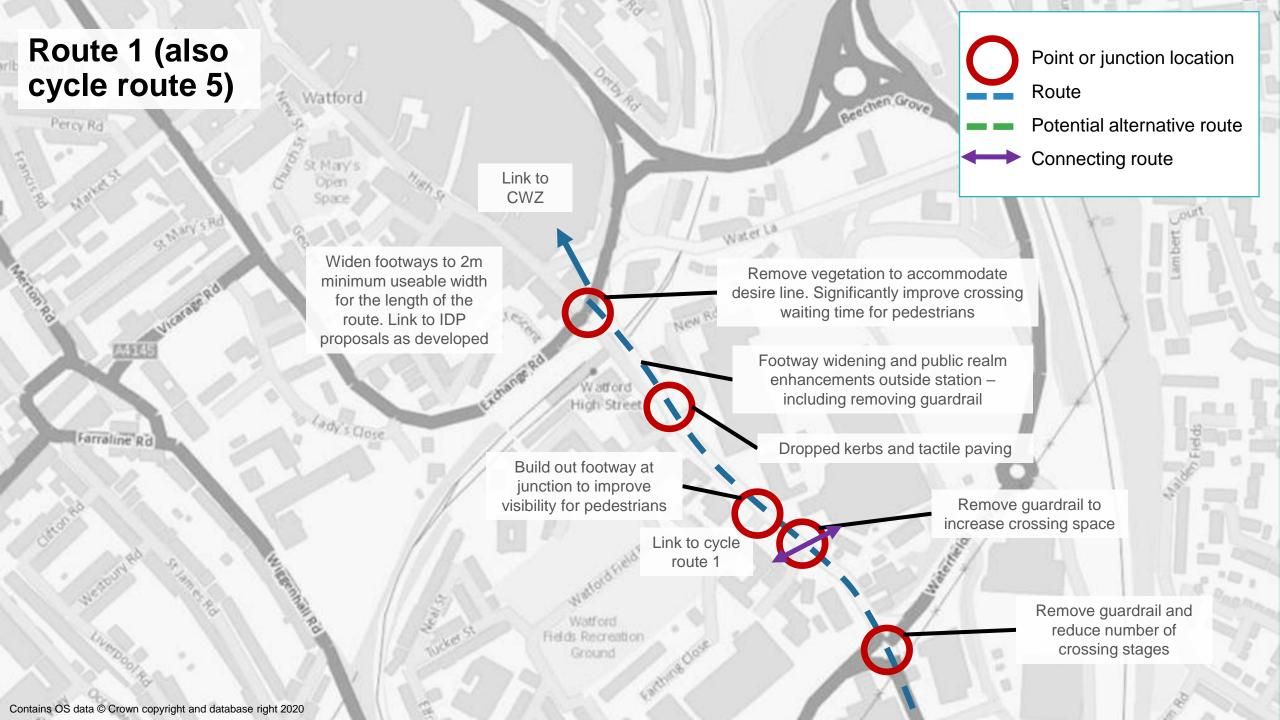
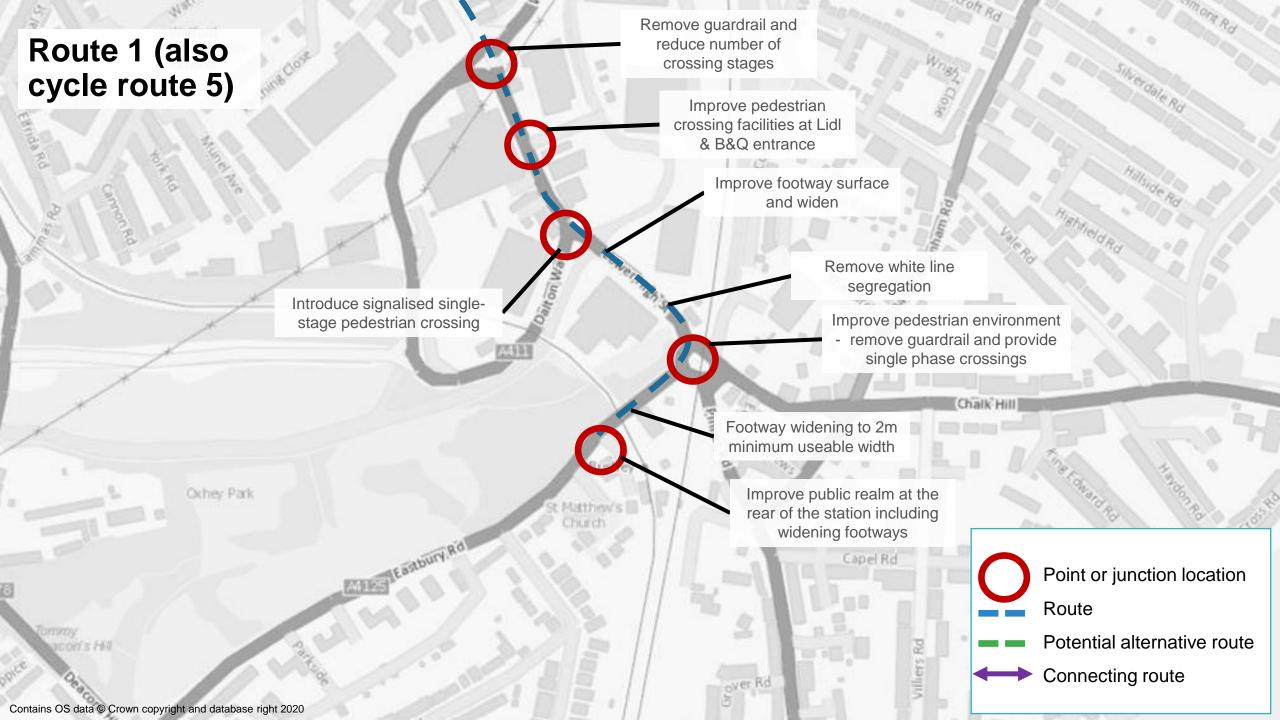
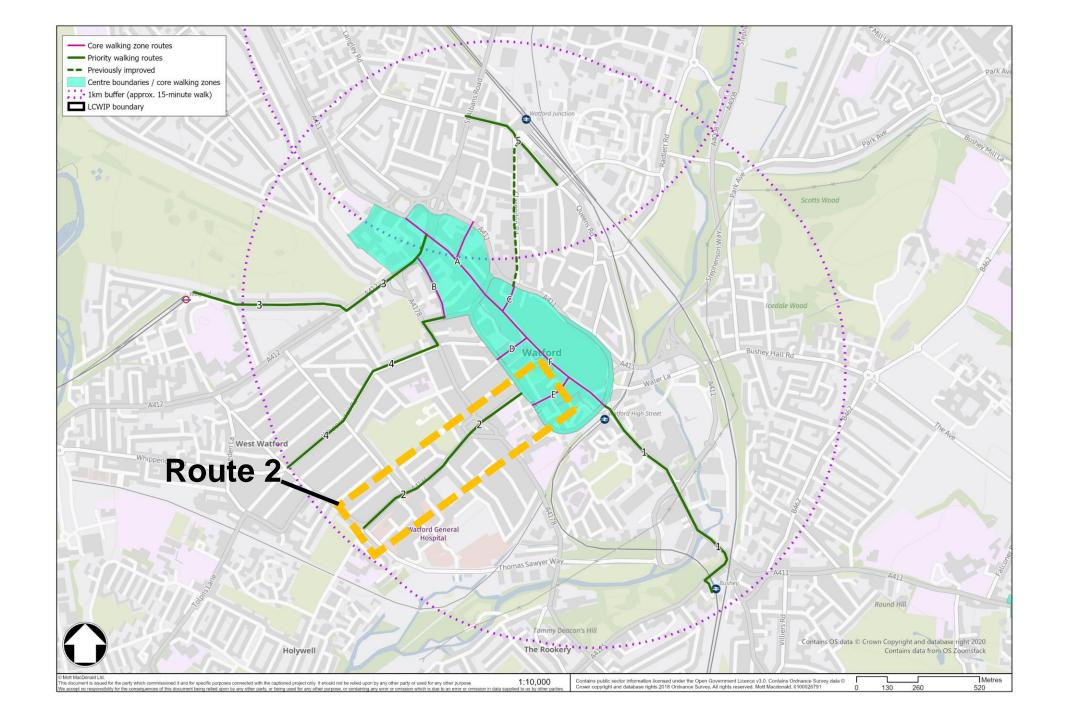
Appendix B Walking Interventions

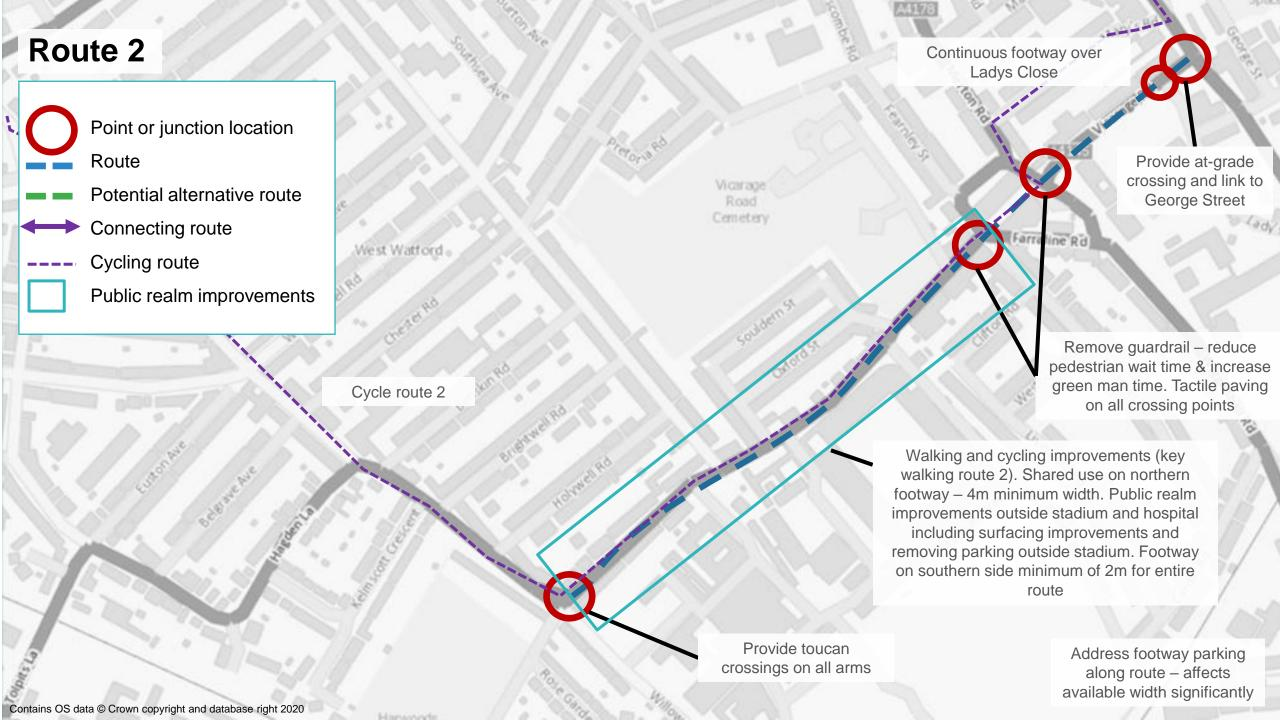
Watford Walking Routes

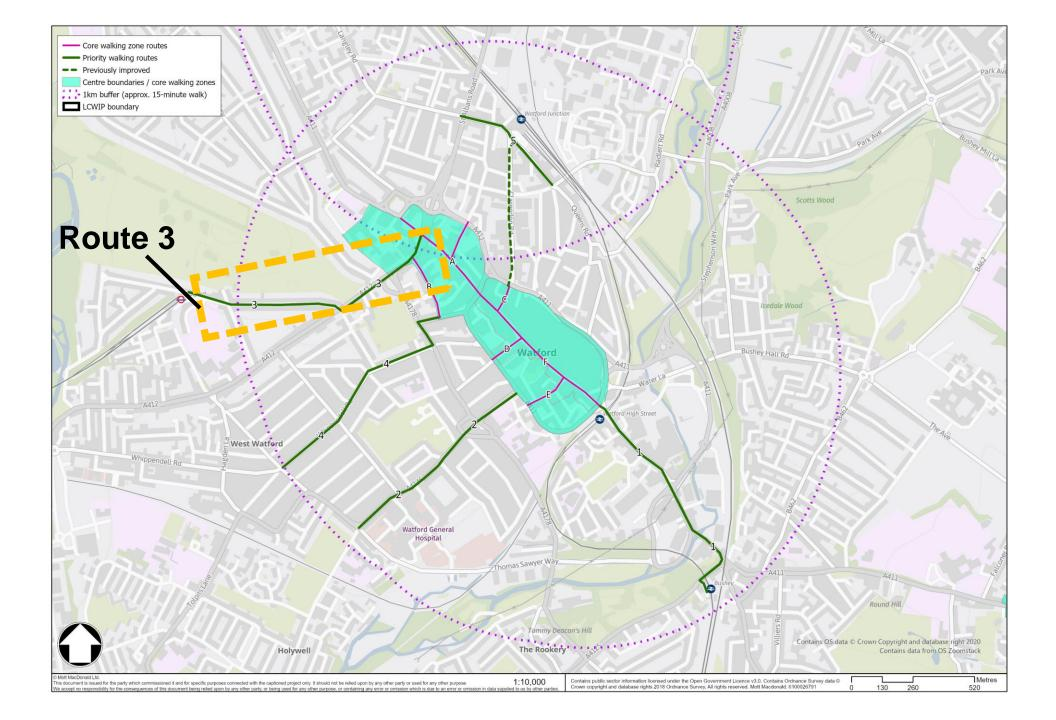


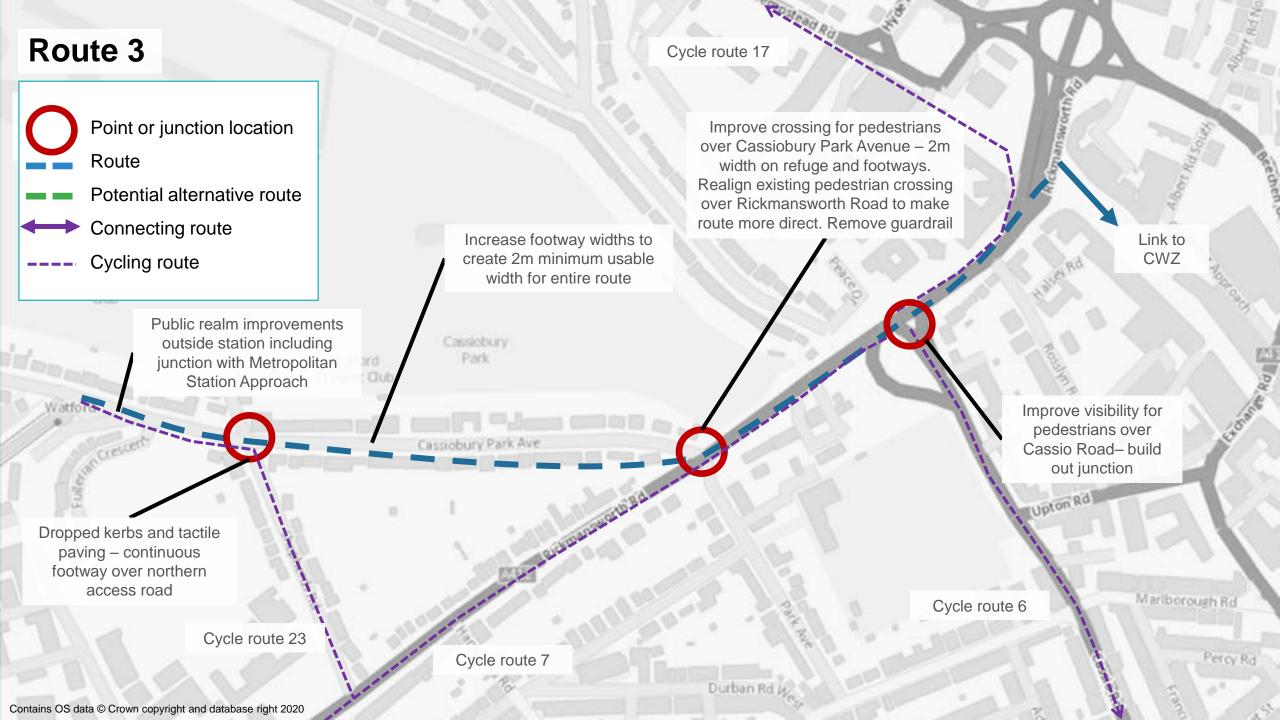


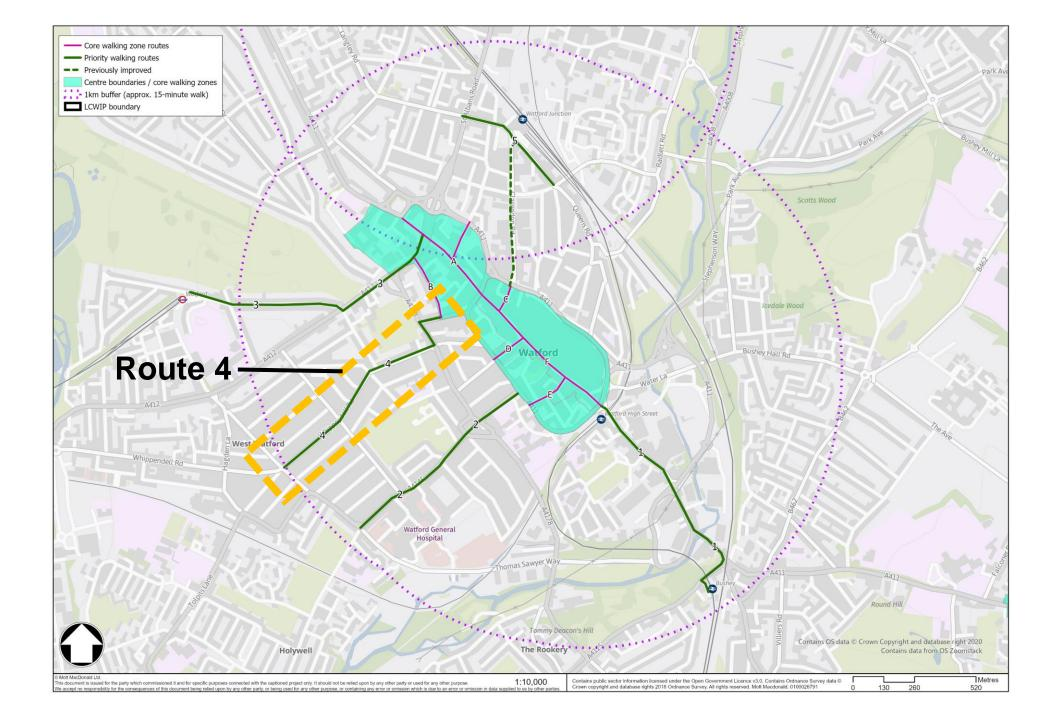












Improve junction for Cycle pedestrians - tighten **Route 4** route 5 radii, provide 2m refuges Widen & maintain Point or junction location footways. Parking Widen footways to 2m enforcement minimum Route Percy Rd Potential alternative route Durban Rd / Connecting route Cycling route Single stage crossing points. Cycle Build out crossings to increase route 6 available space & visibility. Remove guardrail 2m minimum width footways for length of the route - address pinch points Victrage Road Cemetery Single stage pedestrian crossing on all arms with Cycle route 2 improved green man time Cycle route 2 Address footway parking along route - affects available width significantly Contains OS data © Crown copyright and database right 2020

Route 4

Point or junction location
Route
Potential alternative route

Connecting route

--- Cycling route

Improve junction for pedestrians – tighten radii, provide 2m refuges

Durban Rd &

Proposed single stage crossing at existing staggered crossing. Build out crossings to increase available space & visibility.

Remove guardrail

Vicarage

Continuous footway

Replace existing connection to High Street on northern edge of the carriageway with a gentle ramp similar to the facility on the western edge of the carriageway

Provide signalised pedestrian crossing. Reduce carriageway to a minimum to slow traffic and reduce crossing distance – including removing parking bay at the junction

Watford

20

Cycle route 6

Widen & maintain

footways. Parking

enforcement

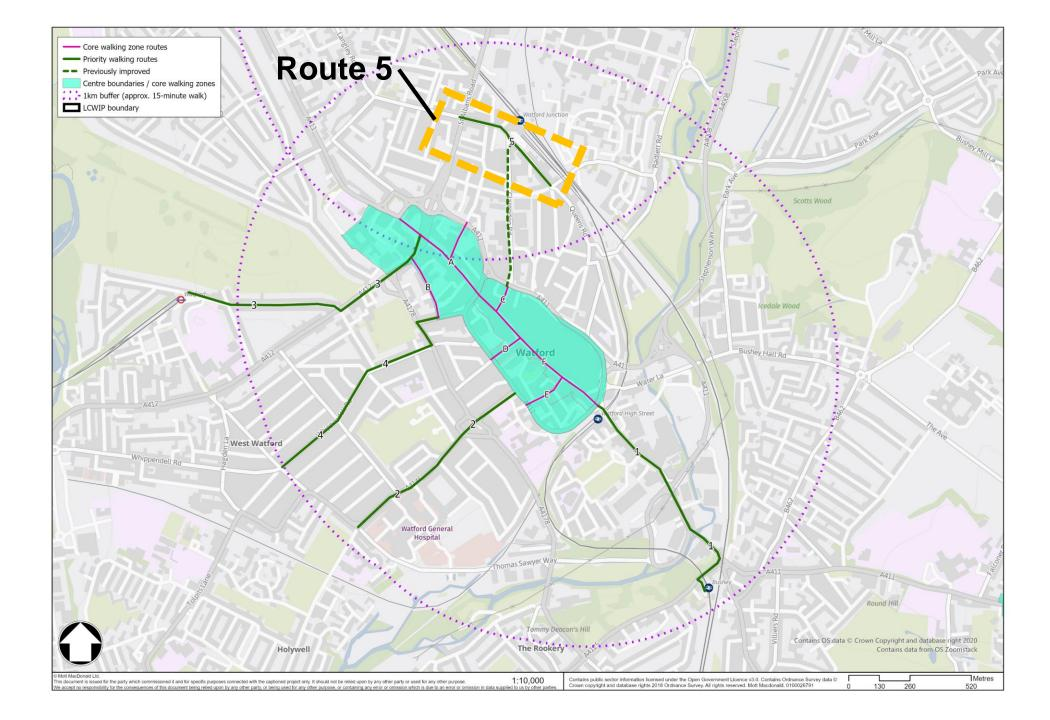
Link to High

Street

Cycle

route 5

Address footway parking along route – affects available width significantly



Route 5



Point or junction location

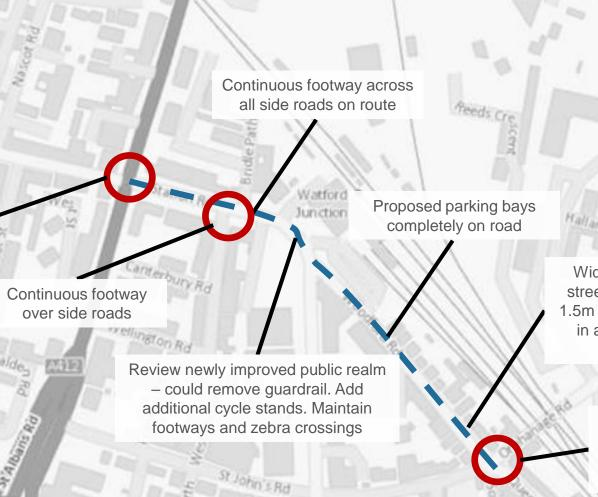
Route

Potential alternative route

Connecting route

--- Cycling route

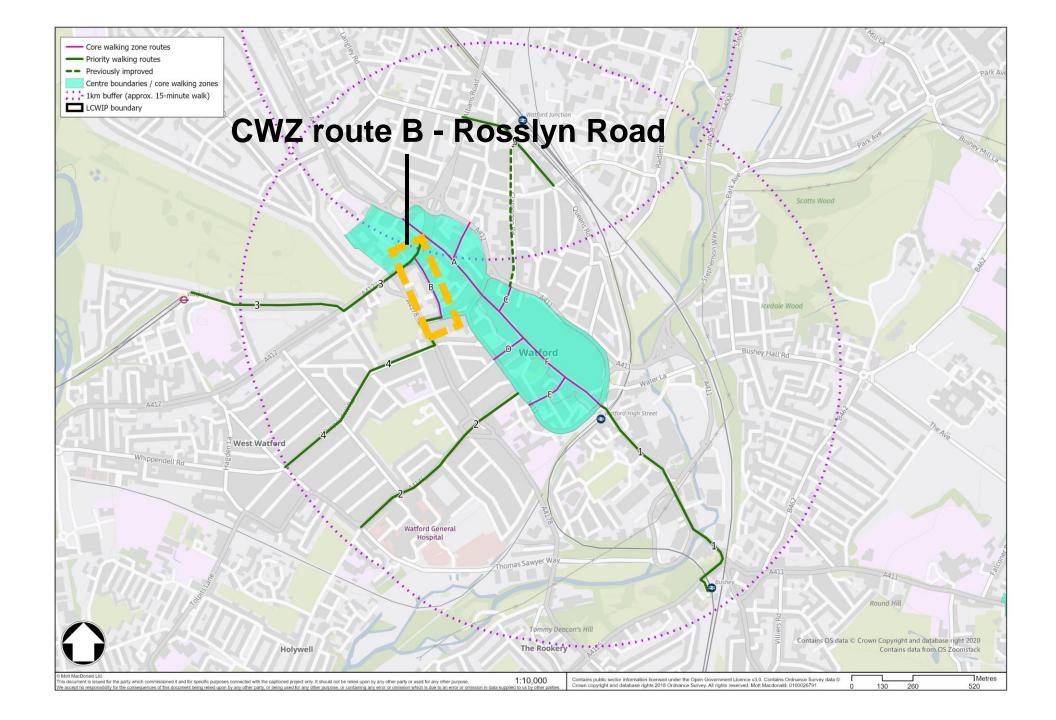
Improve junction for pedestrians. Single stage crossing points and remove guardrail



Widen footways or remove street furniture so widths are 1.5m minimum (2m if possible) in all locations. Resurface footways

Colorial Way

Signalised pedestrian crossing stage added to existing traffic signal junction.



CWZ route B- Rosslyn Road

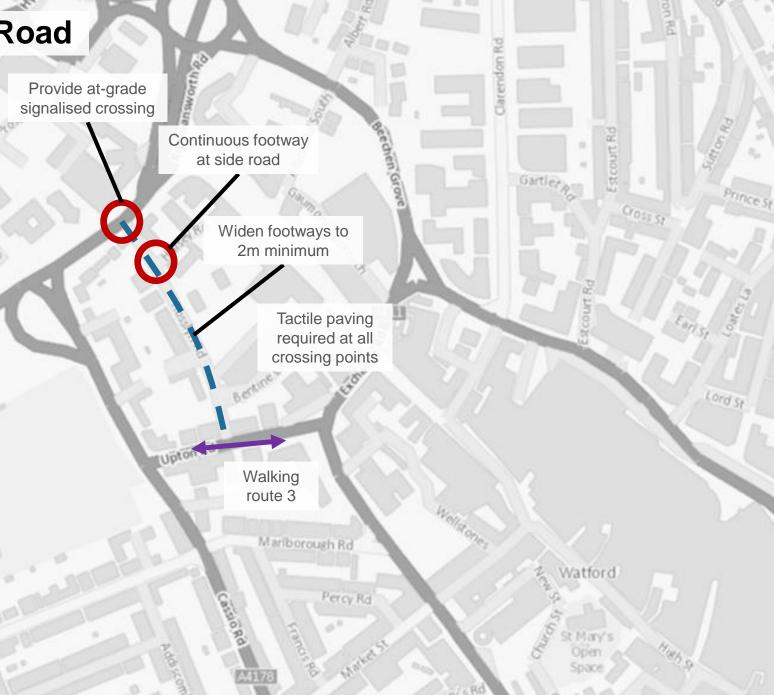
Point or junction location Route

Potential alternative route

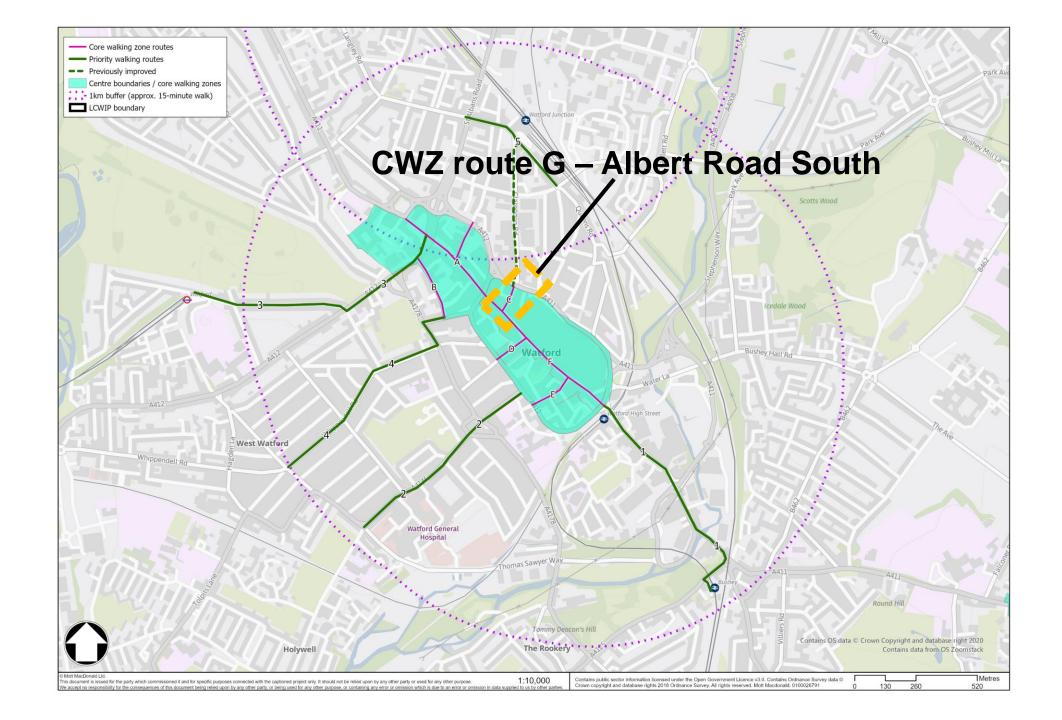
Connecting route

--- Cycling route

Cassiobury



Durban Rd 14



CWZ route G – Albert Road south (cycle route 1)

Point or junction location Route

Potential alternative route

Connecting route

--- Cycling route

siobury

Walking and cycling improvements required (part of CWZ and cycle route 1) to reduce traffic speeds, improve public realm and separate cyclists from pedestrians (similar to the facility on Watford High Street)

Improve crossing for pedestrians and cyclists - reduce crossing time and number of stages. Remove guardrail Continuous footways on side road

Watford

Marlborough Rd

Percy Rd